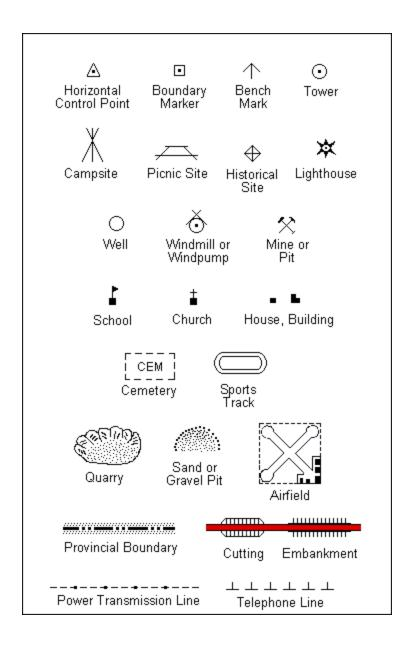
# **Topographic Map Symbols**



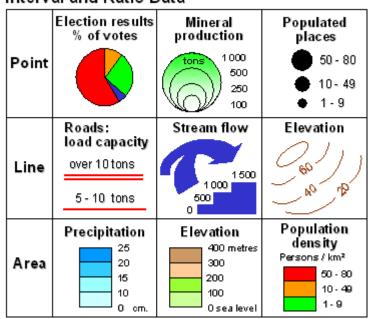
#### **Nominal Data**

Point	airport <b>X</b>	town •	mine	capital ★
Line	river	road	boundary	pipeline
Area	orchard	desert	forest	water

#### Ordinal Data

Point	Airports  Xinternational	Oil well production high	Populated places large
	x regional	medium	medium     small
	Roads	Drainage	Boundaries
	expressway	river	international
Line	major	stream	provincial
	local	creek	county
	Soil quality	Cost of living	Industrial
Area	good	high	regions
Al ea	fair	medium	major
	poor	low	minor

#### Interval and Ratio Data



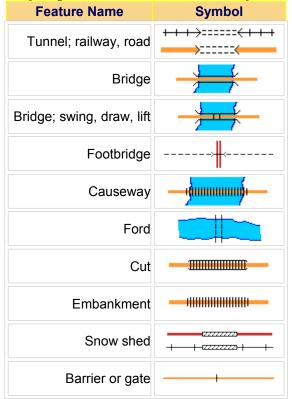
## **Topographic Map Symbols - Roads and Trails**

Feature Name	Symbol
Road - hard surface, all season-4 Lanes (two way road, divided)	
Road - hard surface, all season- 2 Lanes	
Less than 2 Lanes	
Road - loose or stabilized surface, all season-2 Lanes Less than 2 Lanes	2 voies ou plus ———— moins de 2 voies ————
Road - loose surface, dry weather	
Rapid transit route, road	
Road under construction (width and colour vary with classification)	
Vehicle track or winter road	
Trail or portage	
Traffic circle	—ф—
Highway route number	<del>(16)(401)</del>

## **Topographic Map Symbols - Railways and Airports**

Feature Name	Symbol
Railway - multiple track	<del>-11 11 11 11</del>
Railway - single track	
Railway sidings	+++++
Railway - rapid transit	+++++++++
Railway - under construction	+++++
Railway - abandoned	++++
Railway on road	11111111
Railway station	
Airfield; Heliport	$\mathbb{N}_{\mathbb{R}}$
Airfield, position approximate	<b>(</b>
Airfield runways; paved, unpaved	[====]

**Topographic Map Symbols - Other Transportation Features** 



**Topographic Map Symbols - Recreation** 

(Feature Name	Symbol
Sports track	
Swimming pool	
Stadium	
Golf course	8
Golf driving range	
Campground; Picnic site	<b>A</b> ->
Ski area, ski jump	÷
Rifle range with butts	[]]] <b>]</b>
Historic site or point of interest; Navigation light	* *
Aerial cableway, ski lift	

**Topographic Map Symbols - Agriculture and Industry** 

Feature Name	Symbol
Silo	•
Elevator	<b>-</b> E
Greenhouse	:::
Wind-operated device; Mine	8 🛠
Landmark object (with height); tower, chimney, etc.	⊙100
Oil or natural gas facility	.®
Pipeline, multiple pipelines, control valve	—— <u>③</u> —
Pipeline, underground multiple pipelines, underground	
Electric facility	H
Power transmission line multiple lines	·—·—·—· ·—·—②—·—·
Telephone line	
Fence	-xxxx-
Crane, vertical and horizontal	
Dyke or levee	
Firebreak	
Cut line	


**Topographic Map Symbols - Buildings** 

Feature Name	Symbol
School; Fire station; Police station	Police ■ F ■
Church; Non-Christian place of worship; Shrine	<b>∔ ∔</b> +
Building	· • 4
Service centre	•®
Customs post	- CX
Coast Guard station	<b>.</b> ©
Cemetary	[_c_]
Ruins	[ R ]
Fort	<b>F</b>

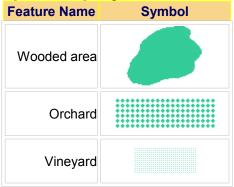
**Topographic Map Symbols - Elevation** 

Feature Name	Symbol	
Horizontal control point; Bench mark with elevation	<u> </u>	
Precise elevation	•224	
Contours; index, intermediate	100	
Depression contours	11111111111111111111111111111111111111	

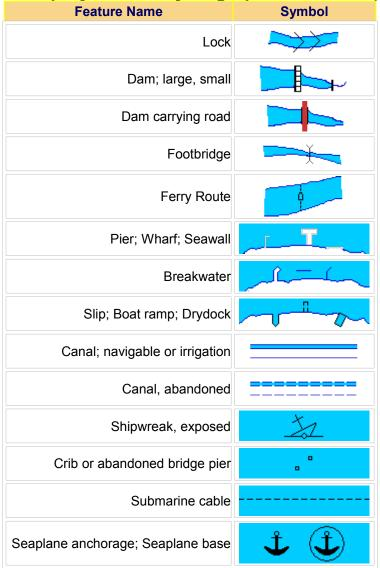
**Topographic Map Symbols - Geology and Geomorphology** 



**Topographic Map Symbols - Land Cover** 



### **Topographic Map Symbols - Hydrographic Features (Man Made)**



**Topographic Map Symbols - Hydrographic Features (Naturally Occurring)** 

Feature Name	Symbol
Falls	
Rapids	
Direction of flow arrow	<b>→</b>
Dry river bed	9200200
Stream - intermittent	
Sand in Water or Foreshore Flats	
Rocky ledge, reef	W CO
Flooded area	大学文
Marsh, muskeg	
Swamp	亦
Well, water or brine; Spring	• \$
Rocks in water or small islands	+ + + +
Water elevation	2520±